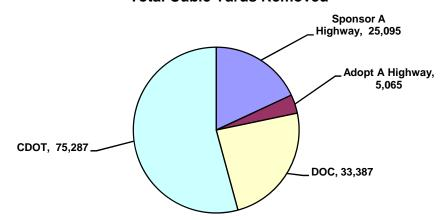
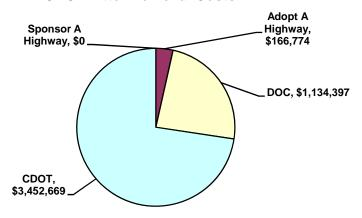
FY '09 Colorado Department of Tranportation Combined Litter Removal Programs

		Total Litter R (Cubic Ya							
Maintenance	Sponsor A	Adam Allinhaan	200	CDCT	Sponsor A	Adam Allimbara	DOO	CDCT	FY '09 Total
Section	Highway	Adopt A Highway	DOC	CDOT	Highway	Adopt A Highway	DOC	CDOT	CDOT Costs
1 - Greeley		686	18	18,199		\$27,704	\$414	\$606,047	\$634,165
2 - Grand Junction		1,426	72	6,996		\$44,271	\$2,794	\$339,419	\$386,484
3 - Durango		686	0	936		\$18,142	\$0	\$75,701	\$93,843
4 - Pueblo		862	151	11,936		\$34,126	\$6,937	\$475,079	\$516,142
5 - Aurora		586	65	4,986		\$18,316	\$5,355	\$482,056	\$505,728
6 - Craig		318	7	608		\$10,307	\$363	\$54,372	\$65,042
7 - Alamosa		235	0	789		\$9,822	\$0	\$85,014	\$94,836
8 - Denver		266	33,074	30,838		\$4,084	\$1,118,533	\$1,334,982	\$2,457,599
Total	25,095	5,065	33,387	75,287	\$0	\$166,774	\$1,134,397	\$3,452,669	\$4,753,840

Total Cubic Yards Removed



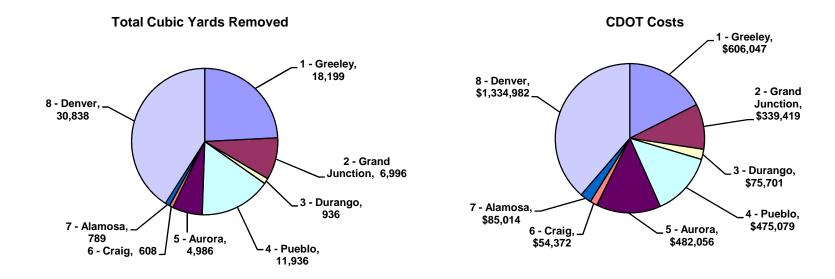
CDOT Litter Removal Costs



In FY '09 the only costs CDOT incurred in relation to Sponsor A Highway were for verification of sign placement and pick-up schedule compliance. In FY '09 corporate sponsors paid Adopt A Highway Litter Removal Service of America, Inc. to remove 25,095 cubic yards of trash, saving CDOT approximately \$1.15M.

FY '09 CDOT Employees Litter Removal Costs

Maintenance Section	Total Litter Removed (Cubic Yards)	Material	Equipment	Labor	Total Cost
1 - Greeley	18,199	\$2,999	\$133,728	\$469,320	\$606,047
2 - Grand Junction	6,996	\$22,893	\$64,163	\$252,363	\$339,419
3 - Durango	936	\$2,890	\$14,706	\$58,105	\$75,701
4 - Pueblo	11,936	\$7,032	\$90,232	\$377,815	\$475,079
5 - Aurora	4,986	\$4,552	\$102,805	\$374,699	\$482,056
6 - Craig	608	\$2,621	\$8,293	\$43,458	\$54,372
7 - Alamosa	789	\$1,679	\$12,585	\$70,750	\$85,014
8 - Denver	30,838	\$2,412	\$519,637	\$812,933	\$1,334,982
Total	75,287	\$47,077	\$946,149	\$2,459,443	\$3,452,669



CDOT pays for all dead animal and hazardous material removal for all litter removal programs.

These figures only include work performed by CDOT. All cost associated with the Sponsor A Highway, Adopt A Highway, or prisoner programs are not included here.

FY '09 Corporate Sponsor A Highway Program

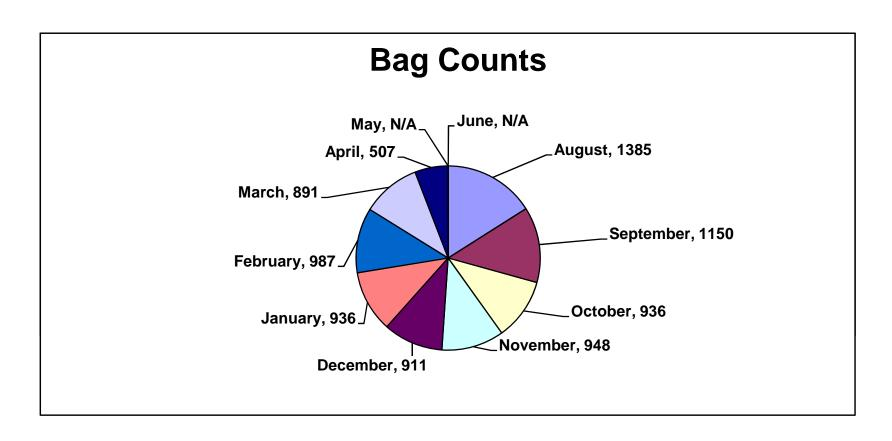
	Total Program	Adopted	Available	Average Monthly Sponsor		
Highway	Miles	Miles	Miles	Cost Per Mile	Monthly Bag	Count FY '09
C-470	26	12	14	\$410	Month	Bag Count
I-25	124	36	88	\$310 - \$335	July	1387
I-70	30	16	14	\$310 - \$335	August	1385
I-76	13	0	13	\$310 - \$325	September	1150
I-225	12	6	6	\$335	October	936
I-270	5	1	4	\$310	November	948
SH 2	9	1	8	\$310	December	911
SH 24	15	0	15	\$310	January	936
SH 30	3	0	3	\$335	February	987
SH 45	9	0	9	\$310	March	891
SH 50	23	0	23	\$310	April	507
SH 78	3	0	3	\$325	May	N/A
SH 83	31	0	31	\$310 - \$335	June	N/A
SH 88	5	0	5	\$310	Total	10,038
SH 93	8	0	8	\$335		
SH 94	8	0	8	\$310		
SH 265	2	0	2	\$335		
US 6	17	2	15	\$310 - \$335		
US 36	9	6	3	\$310 - \$335		
US 40	12	0	12	\$310		
US 85	11	2	9	\$310		
US 285	9	2	7	\$335		
Total	383	84	299			

Adopt A Highway Litter Removal Service of America Inc. is the CDOT vendor that picks up and disposes of all litter and bags, and provides all labor and sign installations associated with this program.

The only costs CDOT incurs for the Sponsor A Highway program involve nominal administrative costs and any removal of hazardous waste and dead animals (these costs will show up under the CDOT page). CDOT might incur traffic control costs for safety reasons in the future.

See Appendix A and B for available and adopted highway segments through the Sponsor A Highway program.

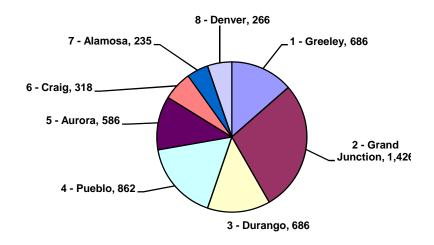
FY '09 Corporate Sponsor A Highway Program

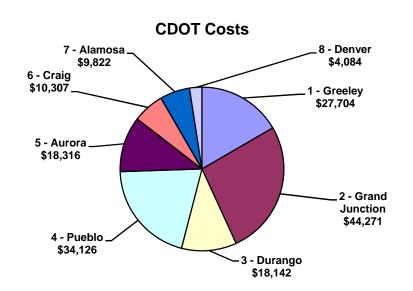


FY '09 Adopt A Highway Volunteers

Maintenance Section	Total Program Miles	Adopted Miles	Available Miles	Groups	Number of Annual Pick-ups	CDOT Cost	Total Litter Removed (Cubic Yards)
1 - Greeley	933	473	460	227	4	\$27,704	686
2 - Grand Junction	1,060	786	275	347	2-4	\$44,271	1,426
3 - Durango	669	366	303	178	2-4	\$18,142	686
4 - Pueblo	1,827	323	1,504	206	4	\$34,126	862
5 - Aurora	1,300	357	943	152	2-4	\$18,316	586
6 - Craig	442	305	136	151	2-4	\$10,307	318
7 - Alamosa	811	422	389	222	2-4	\$9,822	235
8 - Denver	239	155	84	98	2-4	\$4,084	266
Total	7,281	3,187	4,094	1,581		\$166,774	5,065





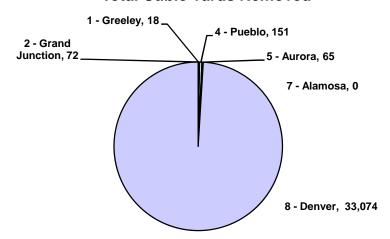


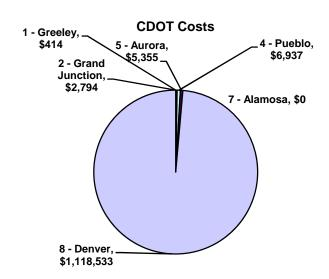
CDOT provides safety training, safety vests and bags, as well as picks up and disposes of all bags of trash collected by through this program.

FY '09 Department of Corrections Litter Removal Program

		Total Litter Removed (Cubic			
Maintenance Section	Coverage Areas	Yards)	Contract Cost	CDOT Cost	Total CDOT Cost
1 - Greeley	Greeley	18	N/A	\$414	\$414
2 - Grand Junction	Grand Junction	72	N/A	\$2,794	\$2,794
3 - Durango	N/A	N/A	N/A	\$0	\$0
4 - Pueblo	I-25 through Peublo	151	N/A	\$6,937	\$6,937
5 - Aurora	Area covered by section 8	65	N/A	\$5,355	\$5,355
6 - Craig	Craig	7	N/A	\$363	\$363
7 - Alamosa	Alamosa	N/A	N/A	\$0	\$0
8 - Denver	Denver Metro Area	33,074	\$479,625	\$638,908	\$1,118,533
		33,387	\$479,625	\$654,772	\$1,134,397

Total Cubic Yards Removed





CDOT provides bags as well as picks up and disposes of all bags of trash collected by through this program.

		1						
HIGHWAY	<u>CITY</u>	MILE MARKER	MILE MARKER	AVAILABLE	MONTHLY FEE PER DIRECTION	<u>DESCRIPTION</u>		
C470	LITTLETON	18	20	EB	\$410.	Broadway to Lucent		
C-470	LITTLETON	10	12	BOTH	\$410.	.25 of a mile W. of Ken Caryl Rd. to . 50 of a mile W. of Kipling Pkwy		
C-470	LITTLETON	6	8	EB	\$410.	.25 of a mile E. of Sh 285 to .10 of a mile E. of Bowles Ave.		
C-470	LITTLETON	12	14	BOTH	\$410.	. 50 of a mile W. of Kipling Pkwy to Sh 121		
C-470	LITTLETON	14	16	BOTH	\$410.	Wadsworth Ave to 2 miles E. of Wadsworth Ave.		
C-470	LITTLETON	16.00	18	BOTH	\$410.	1/2 mile E. of Bowen Farm Rd. to 1/2 mile E. of Jct Sh 75 to 1/2 mile E.		
C-470	LITTLETON	18.00	20.00	WB	\$410.	Lucent to Broadway		
C-470	LITTLETON	22.00	24.00	EB	\$410.	1/2 mile E. of Braodway to .15 of a mile W. of Quebec		
C-470	LITTLETON	24.00	26.00	WB	\$410.	Between Colorado Blvd. & Quebec		
C-470	MORRISON	00.00	2.0	BOTH	\$410.	Sh 70 to .30 of a mile E. of Alameda Ave.		
C-470	MORRISON	2.0	4.0	BOTH	\$410.	.30 of a mile E. of Alameda Ave.to . 25 of a mile W. of Jct Sh 8		
C-470	MORRISON	4.0	6.0	BOTH	\$410.	. 25 of a mile W. of Jct Sh 8 to .25 of a mile E. of Sh 285		
C-470	MORRISON	6.0	8.0	EB	\$410.	.25 of a mile E. of Sh 285 to .10 of a mile E. of Bowles Ave.		
C-470B	LITTLETON	16.00	18.00	EB	\$410.	1/2 mile E. of Jct Sh 75 to 1/2 mile E. of Bowen Farm Rd.		
C-470B	LITTLETON	20.00	22.00	EB	\$410.	500 ft W. of Broadway Over crossing exit		
I-225	AURORA	4.0	5.0	BOTH	\$335	Parker Rd/Jct Sh 83 to Yale Ave.		
I-225	AURORA	9.0	10.0	BOTH	\$335	Jct Sh 30 to Colfax Ave.		
I-225	AURORA	10.0	11.0	BOTH	\$335	Colfax Ave. to 28th Ave		
I-225	AURORA	11.0	12.0	BOTH	\$335	28th Ave to .25 of a mile N. of Smith Rd.		
I-225	DENVER	0.0	1.0	EB	\$335	.25 of a mile S. of Quebec St. to .25 of a mile S. of Yosemite St.		
I-225	DENVER	1.0	2.0	WB	\$335	.30 of a mile S.of Yosemite St. to Tamarac		
I-225	ENGLEWOOD	2.0	3.0	EB	\$335	Tamarac to 1 mile S. of Sh 83/S. Parker Rd.		
I-225	ENGLEWOOD	3.0	4.0	BOTH	\$335	1 mile S. of Sh 83/Parker Rd to Sh 83/Parker Rd.		
I-225N	AURORA	5.0	6.0	BOTH	\$335	1/2 mile N. of Illiff Ave to Yale Ave.		
I-225N	AURORA	8.0	9.0	BOTH	\$335	Jct Sh 30 to 1/2 mile S. of 2nd Ave to		
I-225S	AURORA	6.0	7.0	BOTH	\$335	1/2 mile N. of Illif Ave to S. of Mississippi Ave.		
I-25	BROOMFIELD	227.00	229.00	NB	\$335	1 mile N. of 144th Ave. to Jct SH 7/Lafayette		
I-25	CASTLE ROCK	163.00	165.00	BOTH	\$335	.30 of a mile N. of El Paso Co. Rd. to 2 miles N. of El Paseo Rd.		
I-25	CASTLE ROCK	165.00	167.00	BOTH	\$335	2 miles N. of El Paseo County Rd.to Greenland Rd.		
I-25	CASTLE ROCK	167.00	169.00	BOTH	\$335	1/2 mile S. of Co Rd 74 to 1.5 miles N. of Co Rd 74		
I-25	CASTLE ROCK	169.00	171.00	BOTH	\$335	1.5 miles N. of Co Rd 74 to 7.5 miles N. of Co Rd 56		
I-25	CASTLE ROCK	171.00	173.00	BOTH	\$335	.75 of a mile S. of Co Rd 56 to .75 of a mile N. of Co Rd. 53		
I-25	CASTLE ROCK	173.00	175.00	BOTH	\$335	.75 of a mile N. of Co Rd. 53 to .41 of a mile S. of Tomah Rd.		
I-25	CASTLE ROCK	175.00	177.00	BOTH	\$335	.41 of a mile S. of Tomah Rd. to .58 of a mile N. of Bell Mtn. Pkwy		
I-25	CASTLE ROCK	177.00	177.00	BOTH	\$335	1/2 mile N. of Bell Mtn. Pkwy-1.75 of a mile S. of Plum Creek Pkwy		
I-25	CASTLE ROCK	179.00	181.00	BOTH	\$335	1.75 of a mile S. of Plum Creek Pkwy to Wilcox St/Plum Creek Pkwy		
I-25	CASTLE ROCK	181.00	183.00	NB	\$335	Wilcox St/Plum Creek Pkwy to US 85		
I-25	CASTLE ROCK	183.00	185.00	NB	\$335	US 85 to near N. Canyon Rd		
I-25	CASTLE ROCK	185.00	187.00	BOTH	\$335	N. Canyon Rd to Happy Cyn Rd.		
I-25	CASTLE ROCK	189.00	191.00	BOTH	\$335	.75 of a mile N of Co Rd. Sr 1 to Exit 191		
I-25	CASTLE ROCK	193.00	194.00	NB	\$335.	Prior to Lincoln Ave		
I-25	Co. Springs	119	121	Both	\$325.	Midway to 1 mile N. of Midway		
I-25	Co. Springs	121	123	Both	\$325.	.50 of a mile W. of Pikes Peak Meadows to a mile and half east.		
I-25	Co. Springs	123	125	Both	\$325.	1/2 mile S. of Pikes Peak Meadows-1/2 mile N. of Pikes Peak Meadows		
I-25	Co. Springs	125	127	Both	\$325.	1/2 mile N of Pikes Peak Meadows to Exit 123		
I-25	Co. Springs	127	129	Both	\$325.	Exit 123 to 1 mile N. of Exit 123		
I-25	Co. Springs	129	131	Both	\$325.	1 mile N. of Exit 123 to Ray Nixon Rd.		
I-25	Co. Springs	131	133	Both	\$325.	Ray Nixon Rd. to 1 mile N. of Ray Nixon Rd.		
I-25	Co. Springs	133	135	Both	\$325.	1 mile N. of Ray Nixon Rd to		
I-25	Co. Springs	135	137	Both	\$325.	.032 of a mile S. of Academy Blvd. to Bob Johnson Drive		
I-25	Co. Springs	137	139	Both	\$325.	Bob Johnson Drive to S. Nevada Exit.		
I-25	Co. Springs	139	140	Both	\$310.	24 E. to S. Nevada Exit		
I-25	Co. Springs	140	141	Both	\$310.	Cimarron to S. Nevada Exit		
I-25	Co. Springs	141	142	Both	\$310.	Cimarron to Bijou St.		
I-25	Co. Springs	143	144	Both	\$310. \$310	Uintah St. to Fountaner St.		
I-25 I-25	Co. Springs Co. Springs	144 145	145 146	Both Both	\$310. \$310.	Fountaner St to Fillmore St. Fillmore St. to Garden of the Gods Rd		
I-25	Co. Springs	145	148	Both	\$310.	Rockrimmon Blvd. to .25 of a mile N.of Sh 85		
I-25	Co. Springs	147	149	Both	\$310.	Woodmen Rd. to .25 of a mile N. of SH 85		
I-25	Co. Springs	149	151	Both	\$310.	Woodmen Rd to Briargate Parkway		
1-25	Co. Springs	151	153	Both	\$310.	Briargate Parkway to Interquest Pkwy.		
I-25	Co. Springs	153	155	Both	\$325.	Interquest Parkway to .75 of a mile S. of Rd 52		
I-25	Co. Springs	155	157	Both	\$325.	.75 of a mile S. of Rd 52 to 1 mile N. of North Gate Blvd.		
I-25	Co. Springs	157	159	Both	\$325. 1 mile N. of North Gate Blvd. to 1/2 mile N. of Baptist Rd.			
I-25	Co. Springs	159	161	Both	\$325.	1/2 mile N. of Baptist Rd. to .26 of a mile S. of Monument /SR 105		
I-25	Co. Springs	161	163	Both	\$325.	.26 of a mile S. of Monument/SR 105 to County Line Rd.		
I-25	DENVER	205	206	NB				
I-25	DENVER	206.00	207.00	SB	\$335.	NOT ADOPTABLE		
I-25	DENVER	207.00	208.00	NB	\$335	Broadway to Alameda Ave.		
I-25	DENVER	212	213	SB	\$335	Park Ave./W. 38th Ave. to Speer Ave.		

	l							
		MILE	MILE		MONTHLY FEE PER			
HIGHWAY	CITY	MARKER	MARKER	AVAILABLE	DIRECTION	DESCRIPTION		
I-25	DENVER	213.00	214.00	BOTH	\$335.	Just N. of 38th Ave to 48th Ave		
I-25	DENVER	214.00	215.00	SB	\$335	48th Ave to Just S. of 58th Ave.		
I-25	DENVER	215.00	216.00	SB	\$335	NOT ADOPTABLE		
I-25	DENVER	216.00	217.00	BOTH	\$335	Jct I-76 East to Jct Sh 36 to Boulder		
I-25	DENVER	217.00	218.00	BOTH	\$335	Jct Sh 36 to Boulder to .45 of a mile S. of 84th Ave.		
I-25	DENVER			BOTH		.45 of a mile S. of 84th Ave.to 88th Ave.		
		218.00	219.00		\$335			
I-25	DENVER	219.00	220.00	BOTH	\$335	88th Ave to Thorton Pkwy.		
I-25	DENVER	220.00	221.00	NB	\$335	Thorton Pkwy. To 104th Ave to		
I-25	DENVER	221.00	222.00	NB	\$335	104th Ave. to 1 mile north of 104th Ave.		
I-25	DENVER	222.00	223.00	BOTH	\$335	1 mile north of 104th Ave. to 120th Ave.		
I-25	DENVER	223.00	225.00	NB	\$335	120th Ave to 136th Ave.		
I-25	Pueblo	90.00	91.00	Both	\$310.	1/2 mile S. of County Line Rd. to 1/2 mile N. of County Line Rd.		
I-25	Pueblo	91.00	92.00	Both	\$310.	No Description Available		
I-25	Pueblo	92.00	93.00	Both	\$310.	No Description Available		
I-25	Pueblo	93.00	94.00	Both	\$310.	No Description Available		
I-25	Pueblo	94.00	95.00	Both	\$310.	1/2 mile S. of Pueblo Blvd to Illinois Ave O/C		
I-25	Pueblo	95.00	96.00	Both	\$310.	Illinois Ave. O/C to just N. of Highland Ave O/C		
1-25	Pueblo	96.00	97.00	Both	\$310.	just N. of Highland Ave O/C to Mesa Ave.		
I-25	Pueblo	97.00	98.00	Both	\$310.	Mesa Ave. to 1/4 mile N. of Santa Fe Ave.		
I-25	Pueblo	98.00	99.00	Both	\$310.	1/4 mile N. of Santa Fe Ave. to 8th Street		
I-25	Pueblo	99.00	100.00	Both	\$310.	8th Street to Jct US 50		
I-25	Pueblo	100.00	101.00	Both	\$310.	Jct US 50 to 1/4 mile N. of 29th St		
I-25	Pueblo	101.00	102.00	Both	\$310.	1/4 mile N. of Santa Fe Ave. to Just N. of Eagleridge Blvd.		
I-25	Pueblo	102.00	103.00	Both	\$310.	Just N. of Eagleridge Blvd. to 1 mile N. of Eagleridge Blvd.		
I-25	Pueblo	103.00	104.00	Both	\$310.	1 mile N. of Eagleridge Blvd to 130 Yrds N. of E. Platteville Blvd.		
I-25N	BROOMFIELD	225.00	227.00	BOTH	\$335	136th Ave. to 1 mile N. of 144th Ave.		
I-25N	CASTLE ROCK	191.00	193.00	SB	\$335	Co. Rd 8 to Exit 191 to Lincoln Ave.©		
I-25N	CASTLE ROCK	194.00	195.00	BOTH	\$335	Lincoln to Jct 470		
I-25N	Co. Springs	148	149	Both	\$310.	.25 of a mile N. of SH 85 to Woodmen Rd.		
1-25N	DENVER	205.00	206.00	BOTH	\$335.	University Blvd. to near Downing St.		
						3		
I-25S	CASTLE ROCK	187.0	189.0	BOTH	\$335	Happy Cyn. Rd to .75 of a mile S. of Co Rd. Sr1 ©		
I-25S	Co. Springs	142	143	Both	\$310.	Bijou St to Uintah St		
I-25S	Co. Springs	146	147	Both	\$310.	Rockrimmon Blvd. to Garden of the Gods Rd. ©		
I-270	COMMERCE CITY	0	1.0	BOTH	\$310	SH 76 Jct to E. 64 ST O/C		
I-270	COMMERCE CITY	1.0	2.0	BOTH	\$310	E. 64th ST. O/C to the US 85/US 6 on ramp.		
I-270	COMMERCE CITY	2.0	3.0	BOTH	\$310	On Ramp to the US 85/US 6 to 1 mile S. of the US 85/US 6 Jct.		
I-270	COMMERCE CITY	3.0	4.0	NB	\$310	No Description available		
I-270	DENVER	4.0	5.0	BOTH	\$310	No Description Available		
I-70	DENVER	273.00	274.00	BRIDGE	BRIDGE	******		
I-70	DENVER	274.00	275.00	BRIDGE	BRIDGE	***************************************		
I-70	DENVER	275.00	276.00	BRIDGE	BRIDGE	***************************************		
I-70	DENVER	277.00	278.00	EB	\$335	Dahlia St.to Quebec St.		
I-70	DENVER	279.00	280.00	BOTH	\$335	SH 270 to .50 of a mile W. of Havana St.		
I-70	DENVER	280.00	281.00	EB	\$335	.50 of a mile W. of Havana St.to Peoria St.		
I-70	DENVER	281.00	282.00	BOTH	\$335	Peoria St.to .50 of a mile W. of SH 225		
I-70	DENVER	283.00	284.00	BOTH	\$310	.50 of a mile E. of Sh 225 to .50 of a mile E. of Chambers Rd.		
I-70	DENVER	284.00	285.00	WB	\$310	.50 of a mile E. of Chambers Rd. to Airport Rd.		
I-70	DENVER	286.00	288.00	BOTH	\$335	Tower Rd. to Jct SH 40		
I-70	GOLDEN	259.00	260.00	BOTH	\$310	.25 of a mile W. of W. 32nd Ave.to Denver West Blvd. ©		
I-70	GOLDEN	260.00	261.00	BOTH	\$310	C-470 Colorado Springs to W. 6th Ave.		
I-70	GOLDEN				\$310			
		261.00	262.00	BOTH		W. 6th Ave. W. Colfax Ave.		
I-70	GOLDEN	262.00	263.00	WB	\$310	Denver West Blvd. to W. Colfax Ave.		
I-70	GOLDEN	263.00	264.00	WB	\$310	.25 of a mile W. of W. 32nd Ave.to Denver West Blvd. ©		
I-70	WHEAT RIDGE	264.00	265.00	EB	\$310	.25 of a mile W. of W. 32nd Ave to .25 of a mile W. of SH 58		
I-70	WHEAT RIDGE	265.00	266.00	EB	\$310	.25 of a mile W. of SH 58 to Ward Rd./W.44th Ave.		
I-70	WHEAT RIDGE	268.00	269.00	WB	\$310	.10 of a mile E of Garrison St.to Wadsworth Blvd.		
I-70	WHEAT RIDGE	269.00	270.00	BOTH	\$310	Wadsworth Blvd. to Harlan St./Sheridan Blvd.		
I-70	WHEAT RIDGE	270.00	271.00	EB	\$310	Harlan St./Sheridan Blvd.to Tennyson St.		
I-70B	WHEAT RIDGE	267.00	268.00	EB	\$310	Kipling St. to .10 of a mile E of Garrison St.		
I-70E	DENVER	282.00	283.00	WB	\$335	.50 of a mile W. of SH 225 to . 50 of a mile W. of Chambers Rd.		
I-70E	DENVER	285.00	286.00	BOTH	\$310	Airport Rd. to Tower Rd.		
I-70W	DENVER	271.00	272.00	BOTH	\$310	Tennyson St.to Federal Blvd.		
I-70W	DENVER	278.00	279.00	WB	\$335	SH 270 to Quebec St ©		
I-70W	GOLDEN	258.00	259.00	BOTH	\$310	Denver West Blvd. to W. Colfax Ave.		
I-76	ARVADA	0	1	BOTH	\$310	Jct Sh 70 to just E. of 52nd Street		
I-76	ARVADA	1	2	BOTH	\$310	Just E. of 52.nd Street to .25 of a mile E. of SH 95		
I-76	COMM. CITY	7	8	BOTH	\$335	York St. to 74th Ave.		
	+							
I-76	COMM. CITY	8	10	BOTH	\$335	74th Ave. to 88th Ave.		
I-76	COMM. CITY	10	12	BOTH	\$335	88th Ave. to Jct 85		

				AVAIL	CINTURT LIST	
		NAIL E	NU E		MONTHLYFEE DED	
HIGHWAY	CITY	MILE MARKER	MILE MARKER	AVAILABLE	MONTHLY FEE PER DIRECTION	DESCRIPTION
1-76	DENVER	2	3	BOTH	\$310	.25 of a mile E. of Sh 95 to Federal Blvd.
I-76	DENVER	3	4	BOTH	\$310	Federal Blvd. to Pecos St.
I-76	DENVER	4	5	BOTH	\$310	Pecos St. to Jct. I-25
I-76	DENVER	5	6	BOTH	\$310	Jct I-25 to Jct I-270 eastbound
I-76	DENVER	6	7	BOTH	\$310	Jct I-270 eastbound to York St.
SH 2	DENVER	000.00	1.0	SB	\$310	E. Girard to E. Yale Ave.
SH 2	DENVER	1.0	2.0	BOTH	\$310	E. Yale Ave to .30 of a mile S. of Sh 85
SH 2	DENVER	2.0	3.0	BOTH	\$310	.30 of a mile S. of Sh 85 to E. Mississippi Ave.
SH 2	DENVER	3.0	4.0	BOTH	\$310	E. Mississippi Ave. to .30 of a mile N. of Dakota Ave.
SH 2	DENVER	4.0	5.0	BOTH	\$310	.30 of a mile N. of Dakota Ave.to 4th Ave.
SH 2	DENVER	5.0	6.0	BOTH	\$310	4th Ave to E. Colfax Ave.
SH 2 SH 2	DENVER DENVER	6.0 7.0	7.0 8.0	BOTH BOTH	\$310 \$310	E. Colfax Ave. to 26th Ave. 26th Ave. to 38th Ave.
SH 2	DENVER	8.0	9.0	BOTH	\$310	38th Ave. to 48th Ave.
SH 24	Co Springs	298	299	Both	\$310.	.25 of a mile E. of Canyon Ave. to El Paso Blvd.
SH 24	Co Springs	299	300	Both	\$310.	El Paseo Blvd. to Near Ridge Rd.
SH 24	Co Springs	300	301	Both	\$310.	Near Ridge Rd to .25 of a mile W. of 31st Street
SH 24	Co Springs	301	302	Both	\$310.	.25 of a mile W. of 31st Street to 21st Street
SH 24	Co Springs	302	303	Both	\$310.	21st Street to .45 of a mile W. of 8th Street
SH 24	Co Springs	303	304	Both	\$310.	.45 of a mile W. of 8th Street to near SH 25 Jct.
SH 24	Co Springs	304	305	Both	\$310.	.50 of a mile W. of Las Vegas St.
SH 24	Co Springs	305	306	Both	\$310.	.50 of a mile W. of Las Vegas St. to . 25 of a mile E. of Fountain Bd.
SH 24	Co Springs	306	307	Both	\$310.	.25 of a mile E of Fountain Bd. To .15 of a mile E. of Alvarado Dr.
SH 24 SH 24	Co Springs Co Springs	307 308	308 309	Both Both	\$310. \$310.	.15 of a mile E. of Alvardo Dr. to Jetwing Dr. Jetwing Dr. to .25 of a mile W. of Aeroplaza Dr.
SH 24	Co Springs Co Springs	309	310	Both	\$310.	.25 of a mile W. of Aeroplaza Dr. to Airport Bd.
SH 24	Co Springs	310	311	Both	\$310.	Airport Bd. To Valley St.
SH 265	COMMERCE CITY	1.0	2.0	BOTH	\$335	York St To .25 of a mile N. of E. 56th St.
SH 265	COMMERCE CITY	2.0	3.0	BOTH	\$335	.25 of a mile N. of E. 56th St. to .15 of a mile N. of E. 64th Ave.
SH 30	DENVER	0	1.0	BOTH	\$335	Hampden Ave. to Tamarac St.
SH 30	DENVER	1.0	2.0	BOTH	\$335	Tamaraca St. to .10 of a mile N. of Akron St.
SH 45	Pueblo	0	1	Both	\$310.	Jct I-25 to 1/4 N. of Beulah Ave.
SH 45	Pueblo	1	2	Both	\$310.	1/4 N. of Beulah Ave. to Sherwood Lane
SH 45 SH 45	Pueblo Pueblo	3	3	Both Both	\$310. \$310.	Sherwood Lane to Ivywood Lane Ivywood Lane to Red Creek Springs Rd
SH 45	Pueblo	4	5	Both	\$310.	Red Creek Springs Rd to Goodnight Ave.
SH 45	Pueblo	5	6	Both	\$310.	Goodnight Ave. to 11th St.
SH 45	Pueblo	6	7	Both	\$310.	11th St. to just S. of 24th St.
SH 45	Pueblo	7	8	Both	\$310.	just S. of 24th St. to 1/2 mile S. of SH 50 Jct
SH 50	Pueblo	305.00	306.00	Both	\$310.	No Description Available
SH 50	Pueblo	306.00	307.00	Both	\$310.	1/4 of a mile W. of
SH 50	Pueblo	307.00	308.00	Both	\$310.	1/4 of a mile E. of McCullogh Blvd. E. to Magneto Dr. O/C
SH 50	Pueblo	308.00	309.00	Both	\$310.	Magneto Dr. O/C to just W. of Electronic Dr. O/C
SH 50	Pueblo	309.00	310.00	Both	\$310.	just W. of Electronic Dr. O/C to 1/4 mile E. of Purcell Blvd.
SH 50 SH 50	Pueblo Pueblo	310.00	311.00	Both Both	\$310. \$310.	1/4 mile E. of Purcell Blvd. to mile marker 311
SH 50	Pueblo	311.00 312.00	312.00 313.00	Both	\$310.	Mile marker 311 to Wildhorse Drive Wildhorse Drive to a little under a 1/4 mile W. of Wells Blvd.
SH 50	Pueblo	313.00	314.00	Both	\$310.	A little under a 1/4 mile W> of Wells Blvd. to Outlook Blvd.
SH 50	Pueblo	314.00	315.00	Both	\$310.	Outlook Blvd. to 1/2 mile E. of Elizabeth St.
SH 50	Pueblo	315.00	316.00	Both	\$310.	No Description Available
SH 50	Pueblo	318.00	319.00	Both	\$310.	No Description Available
SH 50	Pueblo	319.00	320.00	Both	\$310.	1/4 mile W. of Langdon St. to 26th Lane
SH 50	Pueblo	320.00	321.00	Both	\$310.	26th Lane to just E. of 28th Lane
SH 50	Pueblo	321.00	322.00	Both	\$310.	Just E. of 28th Lane to just E. of 30 1/2 Lane
SH 50 SH 50	Pueblo	322.00	323.00	Both	\$310. \$310.	Just E. of 30 1/2 Lane to Co Rd 3095 Co Rd 3095 to 1/4 W. of Devine
SH 50	Pueblo Pueblo	323.00 324.00	324.00 325.00	Both Both	\$310. \$310.	1/4 W. of Devine to just E. of 38th Lane
SH 50	Pueblo	325.00	326.00	Both	\$310.	Just E. of 38th Lane to Co Rd 39
SH 50	Pueblo	326.00	327.00	Both	\$310.	Co Rd 39 to 1/4 mile W. of Co Rd. 545
SH 50	Pueblo	327.00	328.00	Both	\$310.	1/4 W. of Co Rd. 545 to 3/4 of a mile E. of Co Rd. 545
SH 50	Pueblo	328.00	329.00	Both	\$310.	3/4 of a mile E. of Co Rd. 545 to Ordance Depot Rd
SH 50	Pueblo	329.00	330.00	Both	\$310.	Ordance Depot Rd to one mile E. of Ordance Depot Rd
SH 78	Pueblo	30.00	31.00	Both	\$325.	SH 45 to Moore Ave.
SH 78	Pueblo	31.00	32.00	Both	\$325.	Moore Ave. to Claremont Ave.
SH 78	Pueblo	32.00	33.00	Both	\$325.	Claremont Ave to County Dump Road
SH 83	Co. Springs	2	3	Both	\$310.	Jct US 85 to CO Rd 285
SH 83 SH 83	Co. Springs Co. Springs	3	5	Both Both	\$310. \$310.	Co Rd 285 to Jetwing Drive Jetwing Drive to El Moro Rd
SH 83	Co. Springs	5	6	Both	\$310.	El Moro Rd to Fountain Blvd.
0.100	Co. Opinigo			2001	ΨΟ10.	

				, , , , , , , , , ,		LIVIONI LIJI
HIGHWAY	CITY	MILE MARKER	MILE MARKER	AVAILABLE	MONTHLY FEE PER DIRECTION	DESCRIPTION
SH 83	Co. Springs	6	7	Both	\$310.	Fountain Blvd. to Shelly Ave.
SH 83	Co. Springs	7	8	Both	\$310.	Shelly Ave. to El Portal Drive
SH 83	Co. Springs	8	9	Both	\$310.	El Portal Drive to Constitution Ave.
SH 83	Co. Springs	9	10	Both	\$310.	Constitution Ave to Hartsock Lane
SH 83	Co. Springs	10	11	Both	\$310.	Hartsock Lane to Austin Bluffs Pkwy.
SH 83	Co. Springs	11	12	Both	\$310.	Austin Bluffs Pkwy to Flintridge Dr.
SH 83	Co. Springs	12	13	Both	\$310.	Flintridge Dr. to Montebello Lane
SH 83	Co. Springs	13	14	Both	\$310.	Montebello Lane to Leaman Drive
SH 83	Co. Springs	14	15	Both	\$310.	Leaman Drive to Woodmen Rd.
SH 83	Co. Springs	15	16	Both	\$310.	Woodmen Rd to Kelly Johnson Blvd.
SH 83	Co. Springs	16	17	Both	\$310.	Kelly Johnson Blvd to Research Pkwy
SH 83	Co. Springs	17	18	Both	\$310.	Research Pkwy to Springcrest Rd
SH 83	Co. Springs	18	19	Both	\$310.	Springcrest Rd to Republic Dr.
SH 83	Co. Springs	19	20	Both	\$310.	Republic Drive to Powers Bd. Proposed
SH 83	Co. Springs	20	21	Both	\$310.	Powers Bd. Proposed to .25 of a mile south of Shoup Rd.
SH 83	Co. Springs	21	23	Both	\$325.	.25 of a mile south of Shoup Rd to North Gate Rd.
SH 83	Co. Springs	23	25	Both	\$325.	North Gate Rd to Co Rd. 1294
SH 83	Co. Springs	25	27	Both	\$325.	Co Rd 1294 to .50 of a mile S. of Walden Way
SH 88	AURORA	20.0	21.0	BOTH	\$310	S. Potomic St. O/C to a 1/2 mile W. of S. Helena St.
SH 88	ENGLEWOOD	17.0	18.0	BOTH	\$310	Jct I-25 to S. Havana St.
SH 88	ENGLEWOOD	18.0	19.0	BOTH	\$310	Havana St. to .10 of a mile W. of S. Peoria St.
SH 88	ENGLEWOOD	19.0	20.0	BOTH	\$310	.10 of a mile W. of Peoria St. to S. Potomic St. O/C
SH 93	GOLDEN	0	1.0	BOTH	\$335	Jct SH 58 to 1/4 of a mile N. of Iowa Dr.
SH 93	GOLDEN	1.0	2.0	BOTH	\$335	1/4 of a mile N. of Iowa Dr. to just N of Pine Ridge Rd.
SH 93	GOLDEN	2.0	3.0	BOTH	\$335	Just N. of Pine Ridge Rd. to W. 58th Ave.
SH 93	GOLDEN	3.0	4.0	BOTH	\$335	W. 58th Ave to 1/4 mile S. of 68th Ave.
SH 93	GOLDEN	4.0	5.0	BOTH	\$335	1/4 mile S. of 68th Ave to one mile North
SH 93	GOLDEN	5.0	6.0	BOTH	\$335	No Decription Available
SH 93	GOLDEN	6.0	7.0	BOTH	\$335	No Decription Available
SH 94	Co. Springs	0	11	Both	\$310.	Petersen Blvd. to Space Village Ave
SH 94	Co. Springs	1	2	Both	\$310.	Space Village Ave to one mile east of Space Village Rd.
SH 94	Co. Springs	2	3	Both	\$310.	Description not available
SH 94	Co. Springs	3	4	Both	\$310.	Description not available
SH 94	Co. Springs	4	5	Both	\$310.	One mile west of Co Rd. 481 to One mile east of Co. Rd 481
SH 94 SH 94	Co. Springs Co. Springs	5	7	Both Both	\$310. \$310.	Co Rd. 481 to Co. Rd 437 Co Rd 437 to Co Rd 425
SH 94	Co. Springs Co. Springs	7	8	Both	\$310. \$310.	Co Rd. 425 to one mile east of Co Rd 425
US 36	BROOMFIELD	48.0	50.0	BOTH	\$335	Sh 121 to 1/2 mile E. Wadsworth Blvd.
US 36	DENVER	55.0	56.0	BOTH	\$335	.35 of a mile W. of Zuni St. to .10 of a mile E. of Pecos St.
US 36	DENVER	56.0	57.0	WB	\$335	.10 of a mile E. of Pecos St. to Broadway
US 36	WESTMINSTER	52.00	53.0	BOTH	\$310	.20 of mile W. of 92nd Ave.to 1/2 mile E. of Sheridan Blvd.
US 36	WESTMINSTER	53.0	54.0	WB	\$310	.10 of a mile E. of 80th Ave to 1/2 mile E. of Sheridan Blvd.
US 36	WESTMINSTER	54.0	55.0	BOTH	\$310	.10 of a mile E. of 80th Ave to .35 of a mile W. of Zuni St.
US 36E	BROOMFIELD	50.0	52.0	BOTH	\$335	.20 of mile W. of 92nd Ave. to 1/2 mile E. of Wadsworth Blvd.
US 36W	BROOMFIELD	49.0	51.0	EB	\$335	Church Ranch Rd. to 1/2 mile W. of Wadsworth Blvd.
US 40	AURORA	305.00	306.00	BOTH	\$310	Lansing St.to Xanadu St.
US 40	DENVER	294.00	295.00	BOTH	\$310	1 mile W. of Main St to Main Street
US 40	DENVER	295.00	296.00	BOTH	\$310	Main St. to .30 of a mile W. of Sh 88
US 40	DENVER	296.00	297.00	BOTH	\$310	.30 of a mile W. of Sh 88 to .20 of a mile W. of Osceda St.
US 40	DENVER	297.00	298.00	BOTH	\$310	.20 of a mile W. of Osceda St.to Broadway
US 40	DENVER	298.00	299.00	BOTH	\$310	Broadway to Lafayette St.
US 40	DENVER	299.00	300.00	BOTH	\$310	Lafayette St to Milwaukee St.
US 40	DENVER	300.00	301.00	BOTH	\$310	Milwaukee St. to Dexter St.
US 40	DENVER	301.00	302.00	BOTH	\$310	Dexter St. to Monaco Pkwy
US 40	DENVER	302.00	303.00	BOTH	\$310	Monaco Pkwy to Tamarac St.
US 40	DENVER	303.00	305.00	BOTH	\$310	Tamarac St. to Lansing St.
US 6	DENVER	279.00	280.00	WB	\$335	.30 of a mile W. of Sh 391 to .20 of a mile E. of Garrison St.
US 6	DENVER	281.00	282.00	BOTH	\$335	.15 of a mile E. of Sh 121 to .35 of a mile S. W. of Sh 95
US 6	DENVER	282.00	283.00	BOTH	\$335	.35 of a mile S. W. of Sh 95 to .10 of a mile W. of Perry St.
US 6	DENVER	283.00	284.00	BOTH	\$335	.10 of a mile W. of Perry St.to .20 of a mile E. of Sh 88
US 6	DENVER	291.00	292.00	BOTH	\$335	.10 of a mile W. of Steele St. to .05 of a mile E. of E. 52nd Ave.
US 6	DENVER	292.00	293.00	BOTH	\$310	.05 of a mile E. of E. 52nd Ave. to 10 of a mile W. of E. 60th Ave.
US 6	DENVER	293.00	294.00	BOTH	\$310	10 of a mile W. of E. 60th Ave. to .25 of a mile W. of E.69th Ave.
US 6	GOLDEN	272.00	273.00	BOTH	\$310	.60 W. of 19th St. to .40 of a mile E. of 19th St.
US 6	GOLDEN	273.00	274.00	BOTH	\$310	.40 of a mile E. of 19th St. Co Rd. 93
US 6	GOLDEN	274.00	275.00	BOTH	\$310	Co. Rd 93 to Sh 40
US 6	GOLDEN	275.00	276.00	BOTH	\$310	Sh 40 to 1 mile East.
US 6	GOLDEN	276.00	277.00	BOTH	\$310	1 mile E. of Sh 40
US 6	GOLDEN	278.00	279.00	Both	\$310	.25 of a mile W. of Union Blvd. to .30 of a mile W. of Sh 391
550	COLDLIN	2.3.00	2, 5.00	Don	ΨΟΤΟ	120 of a fine 17, of officer biva, to loo of a fine W. Of off off

	CORPORATE SPONSOR A HIGHWAY AVAILABLE INVENTORY LIST											
HIGHWAY	CITY	MILE MARKER	MILE MARKER	AVAILABLE	MONTHLY FEE PER DIRECTION	DESCRIPTION						
US 6W	GOLDEN	277.00	278.00	BOTH	\$310	1.25 miles W. of Union Blvd25 of a mile W. of Union Blvd.						
US 85	DENVER	207	208	BOTH	\$310	.25 of a mile S. of Darthmouth Ave. to Yale Ave.						
US 85	DENVER	208	209	BOTH	\$310	Yale Ave. to .10 of a mile N. of W. Jewell Ave.						
US 85	DENVER	209	210	NB	\$310.	Near Yale Ave. to W. Mississppi Ave.						
US 85	ENGLEWOOD	205	206	BOTH	\$310	Chenango Ave.to Oxford Ave.						
US 85	ENGLEWOOD	206	207	BOTH	\$310	Oxford Ave. to .25 of a mile S. of Darthmouth Ave.						
US 85	LITTLETON	200	201	BOTH	\$310	Blakeland Rd to .50 of a mile S. of Mineral Ave.						
US 85	LITTLETON	201	202	BOTH	\$310	.50 of a mile S. of Mineral Ave. to .50 of a mile N of Mineral Ave.						
US 85	LITTLETON	202	203	BOTH	\$310	.50 of a mile N of Mineral Ave.to Ridge Ave.						
US 85	LITTLETON	203	204	BOTH	\$310	Ridge Ave. to .25 of a mile N. of Bowels Ave.						
US 85	LITTLETON	204	205	BOTH	\$310	.25 of a mile N. of Bowels Ave.to Chenango Ave.						
US285	DENVER	255	257	BOTH	\$335	Wadsworth Blvd to Lowell Blvd						
US285	ENGLEWOOD	257	259	BOTH	\$335	Lowell Blvd. to Santa Fe Drive US 85						
US285	ENGLEWOOD	259	261	BOTH	\$335	Santa Fe Drive US 85 to Dowing						
US285	ENGLEWOOD	261	263	BOTH	\$335	Dowing to Colorado Blvd.						

CORPORATE SPONSOR A HIGHWAY ADOPTED SEGMENTS

APPLEACK WINE & SPIRITS			1			1	
CORPORATE SPONSOR HIGHWAY DIRECTION PM 66 2 26 25 30 41 mile £ of Bowles Ave. PAPELEACK WILE & SPRIETS C-470 WB B-10 2 26 10 d a mile £ of Bowles Ave. PAPELEACK WILE & SPRIETS C-470 WB B-10 2 26 10 d a mile £ of Bowles Ave. PAPELEACK WILE & SPRIETS C-470 WB B-10 2 26 10 d a mile £ of Bowles Ave. PAPELEACK WILE & SPRIETS C-470 WB B-10 2 26 10 d a mile £ of Bowles Ave. PAPELEACK WILE & SPRIETS C-470 WB B-10 2 26 10 d a mile £ of Bowles Ave. PARE TABLE HIGH MAN C-470 WB B-10 2 2 2 2 2 2 2 2 2					MILES		
## APPER FACE WHEF & SPRETTS		HIGHWAY	DIRECTION	<u>PM</u>		FREQUENCY	DESCRIPTION
ALTERNATIVE ARTISTATION C-470 WB 18-00 2 25 Rondardey II Learn Stoff II Company First Rondardey II Learn Stoff II Learn Stoff II Company First Rondardey II Learn Stoff I	APPLEJACK WINE & SPIRITS	C-470	WB	6-8	2	26	.25 of a mile E. of Sh 285 to .10 of a mile E. of Bowles Ave.
SURT FAUN HONDA	APPLEJACK WINE & SPIRITS					+	.10 of a mile E. of Bowles Ave.to .25 of a mile W. of Ken Caryl R
AND ROVER DETWER SO. C-470 WB 20-22 2 26 11 of a mile W. Colarecto 17 of the E. of Broundary JORING COM C-470 FB 22-26 2 2 15 of a mile W. Colarecto 17 of Detwer Volume 17 of Detwe							
JORNACCOM				-			
DOBING COM		_				+	
NORDERDIE WINES 1225 WB 0-1 1 26 25 of a mile S. of quarter S. of Yosenhile S. In ARCHINSON RARATINSON NOW PEROVAL 1225 EB 1-2 1 26 30 of a mile S. of quarter S. of Yosenhile S. In ARCHINGE WINES 1-225 WB 2-3 1 26 1 1 26 30 of a mile S. of quarter S. of Yosenhile S. In ARCHINGE WINES 1-225 WB 2-3 1 26 1 1 26 30 of a mile S. of quarter S. of Yosenhile S. In ARCHINGE WINES 1-225 WB 2-3 1 26 30 of a mile S. of quarter S. of Wines S. Of Yosenhile S. In ARCHINGE WINES 1-225 WB 2-3 1 26 30 of a mile S. of Quarter S. Of Yosenhile S. In ARCHINGE WINES 1-225 WB 2-3 1 26 30 of a mile S. of Quarter S. Of Yosenhile S. In ARCHINGE WINES 1-225 WB 18-183 2 1 1 15 50 40 40 50 50 50 50 5							
MARTINSON SNOW REMOVAL 1-225 MB - 7-8 1					-		
InfoRmine Wiffs 1-225 WB 2-3 1 26 InfoRmac to 1 miles of SHR3A. Parker Rd						+	
JOBINS COM							
JORING COM							<u> </u>
AMORIE CONNECTIONS 1-25 SB 181-183 2 12 US \$6 to Wildow SPFlum Creek Playly ADMID ELSON BETCH RICH BROKERS 1-25 SB 181-189 2 12 N. Carpon Rich SH \$6 BORDOS BARB-BQ 1-25 NB 191-193 2 12 Happy Gyn. Rich Brill Brill 1-26 11 Lincoln, 1,000 ft. So ft mile S, of Co Rd Sr1 BORDOS BARB-BQ 1-25 NB 191-194 1 2-6 11 Lincoln, 1,000 ft. So ft mile S, of Co Rd Sr1 BURT KUN HOWDA 1-25 NB 194-195 1 2-6 10 Lincoln Brill 1-7 10 Lincoln				_		-	
DAND ELSON METROL BROKERS 1-25 SB 183-186 2 12 N. Carpon Refu SH 85 DEREK KLIMER BEMAX 1-25 SB 183-189 2 12 Letti 191 to Lincoln Anew Co. Ref 8 DROS SARE BQ 1-25 NB 191-193 2 12 Exti 191 to Lincoln Anew Co. Ref 8 DROS SARE BQ 1-25 SB 193-194 1 2-6 11 Lincoln Anew Co. Ref 8 Lincoln Move Co.							
DERECK KUNER REMAX				-			
BONDS BARB-BQ 1-25 NB 191-193 2 12 Ext 1/191 for London Avev.Co. Rd B 100RING.COM 1-25 NB 193-194 1 26 at Lincoin Avev.Co. Rd B 100RING.COM 1-25 NB 193-194 1 26 at Lincoin Avev.Co. Rd B 100-APP 27 28 100RING.COM 1-25 NB 194-195 1 26 100RING.COM 1-25 NB 195-197 2 2 26 County Line Rd to Arapshoe Rd 100RING.COM 1-25 NB 197-196 1 26 Arapshoe Rd, Lonear Orchard Rd 100RING.COM 1-25 NB 197-196 1 26 Arapshoe Rd, Lonear Orchard Rd 100RING.COM 1-25 NB 197-196 1 26 Arapshoe Rd, Lonear Orchard Rd 100RING.COM 1-25 NB 197-196 1 26 Arapshoe Rd, Lonear Orchard Rd 100RING.COM 1-25 NB 198-199 1 26 Arapshoe Rd, Lonear Orchard Rd 100RING.COM 1-25 NB 198-199 1 26 Relictories where to Inchesive where to Arapshoe 100RING.COM 1-25 NB 198-199 1 26 Relictories where to Inchesive where to Arapshoe 100RING.COM 1-25 NB 199-200 1 26 Relictories where to Inchesive where to Arapshoe 100RING.COM 1-25 NB 199-200 1 26 Relictories where to Inchesive where to Arapshoe 100RING.COM 1-25 NB 199-200 1 26 Relictories where to Inchesive where to Arapshoe 100RING.COM 1-25 NB 199-200 1 26 Relictories where to Inchesive where to Arapshoe 100RING.COM 1-25 NB 199-200 1 26 Relictories where to Inchesive where to Arapshoe 100RING.COM 1-25 NB 199-200 1 26 Relictories where to Inchesive where the Inchesive where to Inchesive where the I						+	
JOBING COM							
The BusinessMages.com							
BURT KUN HONDA 1-25 NB 194-195 1-26 Country Line Rst to Arganboe Rd. 10 Country Line Country Line Rst to Arganboe Rd. 10 Country Line JOBING COM 1-25 NB 195-197 2-26 Country Line Rst to Arganboe Rd. 10 Country Line Arganboe Rd. 10 Resilved Will Line Arganboe Rd. 10 Resilved Will Line Arganboe Rd. 10 Resilved Will Line Arganboe Line Arganboe Rd. 10 Resilved Will Line Arganboe Rd. 10 Resilved Will Line Arg						+	
JOBING COM							
JOBING COM							
JOBING COM		_				+	
GREAT WEST LIFE							
JOBING COM				-			
GREAT WEST LIFE L25			 				
INCREDIBLE WINES 1-25	GREAT WEST LIFE				1		
INCREDIBLE WINES 1-25					1		
INCREDIBLE WINES 1-25					1		
IPS280	INCREDIBLE WINES				1	26	
EBAGS COM	IP5280	I-25	NB	200-201	1	26	
EBAGS.COM 1-25 NB 202-203 1 26 Vale Ave to Evans LOCKTON COMPANIES 1-25 NB 203-204 1 26 Evans to Colorado Blvd. INCREDIBLE WINES 1-25 SB 203-204 1 26 Colorado Blvd. to EvanS JOBING.COM 1-25 SB 204-205 1 26 University Blvd. to Colorado Blvd. HEIN & ASSOC. LLP 1-25 NB 204-205 1 26 Colorado Blvd. to University Blvd. EBAGS.COM 1-25 NB 206-207 1 26 Near Downing St. to Broadway JOBING.COM 1-25 SB 207-208 1 26 Alameda to Broadway JOBING.COM 1-25 SB 208-209 1 26 Alameda to Broadway JOBING.COM 1-25 NB 208-209 1 26 Alameda Nev. to .6th Ave East. JOBING.COM 1-25 NB 209-210 1 26 Al 6th St., 1/4 mile S. of 6th St. off ramp INVESCO FIELD	EBAGS.COM	I-25	SB	201-202	1	26	Yale Ave. to Hampden Ave.
LOCKTON COMPANIES	EBAGS.COM	I-25	NB	201-202	1	26	Hampden Ave. to Yale Ave
INCREDIBLE WINES 1-25	EBAGS.COM	I-25	NB	202-203	1	26	Yale Ave to Evans
JOBING.COM	LOCKTON COMPANIES	I-25	NB	203-204	1	26	Evans to Colorado Blvd.
HEIN & ASSOC. LLP I-25 NB 204-205 1 26 Near Downing St. to Broadway JOBING COM I-25 NB 206-207 1 26 Near Downing St. to Broadway JOBING COM I-25 SB 207-208 1 26 Alameda lo Broadway JOBING COM I-25 NB 208-209 1 26 6th Ave to Alameda Ave 6th Ave East. JOBING COM I-25 NB 208-209 1 26 Alameda Ave. to . 6th Ave East. JOBING COM I-25 NB 209-210 1 26 Alameda Ave. to . 6th Ave East. JOBING COM I-25 NB 209-210 1 26 Alameda Ave. to . 6th Ave East. JOBING COM I-25 NB 209-210 1 26 Alameda Ave. to . 6th Ave East. JOBING COM I-25 NB 210-209 1 26 Alameda Ave. to . 6th Ave East. JOBING COM I-25 NB 210-209 1 26 Alameda Ave. to . 6th Ave East. JOBING COM I-25 NB 210-201 1 26 Alameda Ave. to . 6th Ave East. JOBING COM I-25 NB 210-201 1 26 Alameda Ave. to . 6th Ave East. JOBING COM I-25 NB 210-211 1 26 Alameda Ave. to . 6th Ave East. JOBING COM I-25 NB 210-211 1 26 Alameda Ave. to . 6th Ave East. JOBING COM I-25 NB 210-2211 1 26 Alameda Ave. to . 6th Ave East. JOBING COM I-25 NB 210-211 1 26 Alameda Ave. to . 6th Ave East. JOBING COM I-25 NB 210-211 1 26 Alameda Ave. to . 6th Ave. Bast. JOBING COM I-25 NB 210-211 1 26 Alameda Ave. to . 6th Ave. East. JOBING COM I-25 NB 211-212 1 26 Zord Ave. to . 2ord Ave. Zord Ave. Zo	INCREDIBLE WINES	I-25			1	26	Colorado Blvd. to EvanS
EBAGS COM	JOBING.COM		SB	204-205	1	26	University Blvd. to Colorado Blvd.
JOBING COM				-	1	26	
JOBING.COM	EBAGS.COM				1	26	Near Downing St. to Broadway
IP5280							<u> </u>
JOBING.COM						+	
JOBING.COM							
INVESCO FIELD							
INVESCO FIELD							
JOBING.COM							
ZEMMAN PRODUCTIONS							
VAN GILDER INSURANCE I-25 NB 212-213 1 26 Speer Ave. to Park Ave./W. 38th Ave. AMERICAN EXTERIORS I-25 NB 213-214 1 26 Park Ave./W. 38th Ave. to Jct I-70 AMERICAN EXTERIORS I-25 SB 213-214 1 26 Park Ave./W. 38th Ave. to Jct I-70 JOBING.COM I-25 NB 215-216 1 26 58th St. to L-76 East HARPER LAW FIRM I-25 SB 218-219 1 26 Near 88th St. to near 84th St. JOBING.COM I-25 SB 218-219 1 26 Near 88th St. to near 84th St. JOBING.COM I-25 SB 220-221 1 26 at Thorton, 1000 ft N. of Thorton Bridge o/c USAIRPORT PARKING I-25 SB 221-222 1 26 at 136th St. to 120th Ave. USAIRPORT PARKING I-25 SB 222-225 2 26 at 136th St. to 120th Ave. USAIRPORT PARKING I-25 SB 227-229 2 26 Jct SH 7/Lafayett			0.0				10 10 10
AMERICAN EXTERIORS 1-25 NB 213-214 1 26 Park Ave./W. 38th Ave. to Jct I-70 AMERICAN EXTERIORS 1-25 NB 213-214 1 26 Park Ave./W. 38th Ave. to Jct I-70 Park Ave./W. 32th Ave. to Deriver West Bivd. to 25 of a mile W. of W. 32nd Ave. Park Ave./W. 32th Ave. to Jct I-70 P							
AMERICAN EXTERIORS I-25 SB 213-214 1 26 Park Ave./W. 38th Ave. to Jct I-70 JOBING.COM I-25 NB 215-216 1 26 S8th St. to Jct -76 East Near 88th St. to near 84th St. JOBING.COM I-25 SB 218-219 1 26 Near 88th St. to near 84th St. Near 88th St. to near 84th St. JOBING.COM I-25 SB 220-221 1 26 I mile N. of 104th Ave to 104th Ave. USAIRPORT PARKING I-25 SB 221-222 I 26 I mile N. of 104th Ave to 104th Ave. USAIRPORT PARKING I-25 SB 227-229 2 26 Jot SH //Lafayette to 1 mile N. of 144th Ave. USAIRPORT PARKING I-270 SB 3-4 I 26 JOBING.COM I-70 EB 262-263 I 12 W. Colfax Ave. to Denver West Blvd. APPLEJACK WINE & SPIRITS I-70 EB 264-265 APPLEJACK WINE & SPIRITS I-70 WB 265-266 I 12 JOBING.COM I-70 WB 267-268 I 12 JOBING.COM I-70 EB 268-269 I 12 Harlan Ave to Tennyson St. JOBING.COM I-70 WB 272-273 I 26 JA PPCO, N. A of mile E. of Exit 273			-		+		
JOBING.COM							
HARPER LAW FIRM			 				
JOBING.COM							
USAIRPORT PARKING							
USAIRPORT PARKING I-25 SB 223-225 2 26 at 136th St. to 120th Ave. USAIRPORT PARKING I-25 SB 227-229 2 26 Jct SH 7/Lafayette to 1 mile N. of 144th Ave. USAIRPORT PARKING I-270 SB 3-4 1 26 1/2 mile N. of Qubec to 1/2 mile S. of Dahlia APPLEJACK WINE & SPIRITS I-70 EB 262-263 1 12 W. Colfax Ave. to Denver West Bivd. APPLEJACK WINE & SPIRITS I-70 EB 263-264 1 12 Denver West Bivd. to .25 of a mile W. of W. 32nd Ave. APPLEJACK WINE & SPIRITS I-70 WB 264-265 1 12 .25 of a mile W. of W. 32nd Ave to .25 of a mile W. of SH 58 APPLEJACK WINE & SPIRITS I-70 WB 265-266 1 12 .25 of a mile W. of SH 58 to Ward Rd./W.44th Ave. ECHTER'S GREENHOUSES I-70 WB 267-268 1 12 .10 of a mile E of Garrison St. to Kipling St. ECHTER'S GREENHOUSES I-70 EB 268-269 1 12 .10 of a mile E of Garrison St. to Wadsworth Bivd.							
USAIRPORT PARKING I-25 SB 227-229 2 26 Jct SH 7/Lafayette to 1 mile N. of 144th Ave. USAIRPORT PARKING I-270 SB 3-4 1 26 1/2 mile N. of Qubec to 1/2 mile S. of Dahlia APPLEJACK WINE & SPIRITS I-70 EB 262-263 1 12 W. Colfax Ave. to Denver West Blvd. APPLEJACK WINE & SPIRITS I-70 EB 263-264 1 12 Denver West Blvd. to .25 of a mile W. of W. 32nd Ave. APPLEJACK WINE & SPIRITS I-70 WB 264-265 1 12 .25 of a mile W. of W. 32nd Ave to .25 of a mile W. of SH 58 APPLEJACK WINE & SPIRITS I-70 WB 265-266 1 12 .25 of a mile W. of W. 32nd Ave to .25 of a mile W. of SH 58 to Ward Rd./W.44th Ave. ECHTER'S GREENHOUSES I-70 WB 267-268 1 12 .25 of a mile W. of SH 58 to Ward Rd./W.44th Ave. ECHTER'S GREENHOUSES I-70 WB 268-269 1 12 .10 of a mile E of Garrison St. to Kipling St. ECHTER'S GREENHOUSES I-70 EB 270-271 1 12 Harlan							
USAIRPORT PARKING I-270 SB 3-4 1 26 1/2 mile N. of Qubec to 1/2 mile S. of Dahlia APPLEJACK WINE & SPIRITS I-70 EB 262-263 1 12 W. Colfax Ave. to Denver West Blvd. APPLEJACK WINE & SPIRITS I-70 EB 263-264 1 12 Denver West Blvd.to. 25 of a mile W. of W. 32nd Ave. APPLEJACK WINE & SPIRITS I-70 WB 264-265 1 12 .25 of a mile W. of W. 32nd Ave to .25 of a mile W. of SH 58 Ave to .25 of a mile W. of W. 32nd Ave. ECHTER'S GREENHOUSES I-70 WB 267-268 1 12 .10 of a mile E of Garrison St. to Kipling St. <td></td> <td></td> <td></td> <td></td> <td></td> <td></td> <td></td>							
APPLEJACK WINE & SPIRITS I-70 EB 262-263 1 12 W. Colfax Ave. to Denver West Blvd. APPLEJACK WINE & SPIRITS I-70 EB 263-264 1 12 Denver West Blvd. to .25 of a mile W. of W. 32nd Ave. APPLEJACK WINE & SPIRITS I-70 WB 264-265 1 12 .25 of a mile W. of W. 32nd Ave to .25 of a mile W. of SH 58 APPLEJACK WINE & SPIRITS I-70 WB 265-266 1 12 .25 of a mile W. of SH 58 to Ward Rd./W.44th Ave. ECHTER'S GREENHOUSES I-70 WB 267-268 1 12 .10 of a mile E of Garrison St. to Kipling St. ECHTER'S GREENHOUSES I-70 EB 268-269 1 12 .10 of a mile E of Garrison St. to Wadsworth Blvd. JOBING.COM I-70 EB 270-271 1 12 Harlan Ave to Tennyson St. JOBING.COM I-70 WB 272-273 1 26 at Pecos, 1/8 of mile E. of Exit 273		_	+		-		,
APPLEJACK WINE & SPIRITS I-70 EB 263-264 1 12 Denver West Blvd.to .25 of a mile W. of W. 32nd Ave. APPLEJACK WINE & SPIRITS I-70 WB 264-265 1 12 .25 of a mile W. of W. 32nd Ave to .25 of a mile W. of SH 58 APPLEJACK WINE & SPIRITS I-70 WB 265-266 1 12 .25 of a mile W. of SH 58 to Ward Rd./W.44th Ave. ECHTER'S GREENHOUSES I-70 WB 267-268 1 12 .10 of a mile E of Garrison St. to Kipling St. ECHTER'S GREENHOUSES I-70 EB 268-269 1 12 .10 of a mile E of Garrison St. to Wadsworth Blvd. JOBING.COM I-70 EB 270-271 1 12 Harlan Ave to Tennyson St. JOBING.COM I-70 WB 272-273 1 26 at Pecos, 1/8 of mile E. of Exit 273							
APPLEJACK WINE & SPIRITS I-70 WB 264-265 1 12 .25 of a mile W. of W. 32nd Ave to .25 of a mile W. of SH 58 APPLEJACK WINE & SPIRITS I-70 WB 265-266 1 12 .25 of a mile W. of SH 58 to Ward Rd./W.44th Ave. ECHTER'S GREENHOUSES I-70 WB 267-268 1 12 .10 of a mile E of Garrison St. to Kipling St. ECHTER'S GREENHOUSES I-70 EB 268-269 1 12 .10 of a mile E of Garrison St. to Wadsworth Blvd. JOBING.COM I-70 EB 270-271 1 12 Harlan Ave to Tennyson St. JOBING.COM I-70 WB 272-273 1 26 at Pecos, 1/8 of mile E. of Exit 273							
APPLEJACK WINE & SPIRITS I-70 WB 265-266 1 12 .25 of a mile W. of SH 58 to Ward Rd./W.44th Ave. ECHTER'S GREENHOUSES I-70 WB 267-268 1 12 .10 of a mile E of Garrison St. to Kipling St. ECHTER'S GREENHOUSES I-70 EB 268-269 1 12 .10 of a mile E of Garrison St. to Wadsworth Blvd. JOBING.COM I-70 EB 270-271 1 12 Harlan Ave to Tennyson St. JOBING.COM I-70 WB 272-273 1 26 at Pecos, 1/8 of mile E. of Exit 273			+				
ECHTER'S GREENHOUSES I-70 WB 267-268 1 12 .10 of a mile E of Garrison St. to Kipling St. ECHTER'S GREENHOUSES I-70 EB 268-269 1 12 .10 of a mile E of Garrison St. to Wadsworth Blvd. JOBING.COM I-70 EB 270-271 1 12 Harlan Ave to Tennyson St. JOBING.COM I-70 WB 272-273 1 26 at Pecos, 1/8 of mile E. of Exit 273			ļ				
ECHTER'S GREENHOUSES I-70 EB 268-269 1 12 .10 of a mile E of Garrison St.to Wadsworth Blvd. JOBING.COM I-70 EB 270-271 1 12 Harlan Ave to Tennyson St. JOBING.COM I-70 WB 272-273 1 26 at Pecos, 1/8 of mile E. of Exit 273							
JOBING.COM I-70 EB 270-271 1 12 Harlan Ave to Tennyson St. JOBING.COM I-70 WB 272-273 1 26 at Pecos, 1/8 of mile E. of Exit 273			+		_		
JOBING.COM I-70 WB 272-273 1 26 at Pecos, 1/8 of mile E. of Exit 273							
			+		-		\ \ \ \ \ \ \ \ \ \ \ \ \ \ \ \ \ \ \

CORPORATE SPONSOR A HIGHWAY ADOPTED SEGMENTS

				MILES		
CORPORATE SPONSOR	<u>HIGHWAY</u>	DIRECTION	<u>PM</u>	<u>ADOPTED</u>	FREQUENCY	DESCRIPTION
JOBING.COM	I-70	WB	276-277	1	26	Dahlia to Vasquez
COLORADO RAPIDS SOCCER	I-70	WB	277-278	1	26	at Quebec, Quebec to Vasquez
COLORADO RAPIDS SOCCER	I-70	EB	278-279	1	26	at Quebec, Quebec to Monoco
AMERICAN EXTERIORS	I-70	EB	279-280	1	26	SH 270 to .50 of a mile W. of Havana St.
AMERICAN EXTERIORS	I-70	WB	279-280	1	26	SH 270 to .50 of a mile W. of Havana St.
JOBING.COM	I-70	WB	280-281	1	26	at Peoria, 1000 ft. E. of Peoria Bridge u/c
JOBING.COM	I-70	EB	282-283	1	26	at Jct 225, Exit 283, 225 to Chambers Rd.
USAIRPORT PARKING	I-70	EB	284-285	1	26	.50 of a mile E. of Chamber Rd. to Airport Rd.
TUFF SHED	SH 2	NB	0-1	1	12	E. Girard to E. Yale Ave.
JOBING.COM	US 36	EB	53-54	1	12	at Sheridan, 1/4 mile E. of Sheridan-92 Ave. on ramp
JOBING.COM	US 36	EB	56-57	1	26	Broadway to .10 of a mile E. of Pecos St.
MARTINSON SNOW REMOVAL	US 36	WB	49-51	2	26	1000 ft E. of Church Ranch Rd. Exit
PRESTIGE IMPORTS	US 6	EB	279-280	1	26	.30 of a mile W. of Sh 391 to .20 of a mile E. of Garrison St.
PRESTIGE IMPORTS	US 6	WB	280-281	1	26	.15 of a mile E. of Sh 121 to Garrison St.
JOBING.COM	US 6	EB	280-281	1	26	Garrison St to .15 of a mile E. of Sh 121
SWINGLE LAWN & TREE	US285	WB	261-262	1	12	0.29 of a mile E. of University to Downing St.
SWINGLE LAWN & TREE	US285	EB	262-263	1	12	0.29 of a mile E. of University to Parkway Dr.
AMERICAN EXTERIORS	US85	SB	208-209	1	12	Yale Ave. to .10 of a mile N. of W. Jewell Ave.
JOBING.COM	US85	SB	209-210	1	12	W. Mississippi ave. to Jewel Ave.
AMERICAN EXTERIORS	US85	NB	209-210	1	12	W. Mississippi ave. to Jewel Ave.